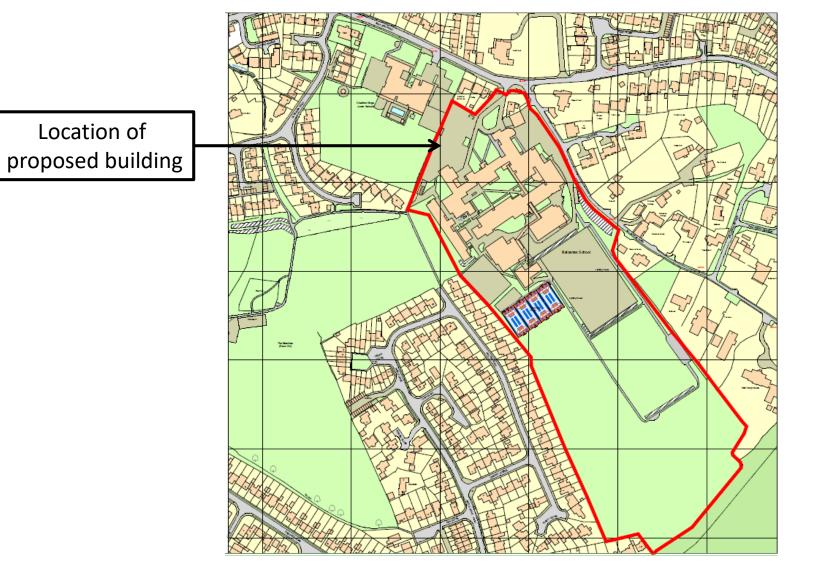
### Balcarras School, East End Road

## 20/01370/FUL

Construction of new modular building to accommodate up to 120 year seven pupils from September 2021 - Summer 2022 following which the proposed building is to be repurposed for educational use by Balcarras Academy Trust

## Site location plan




Page 2

## Block plan



# Page 4

## The application site

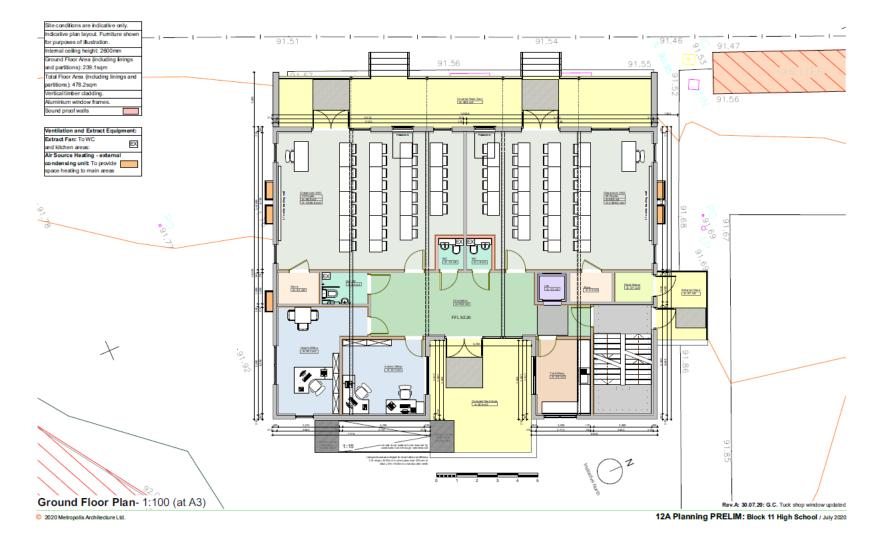


Location of proposed building

## The application site




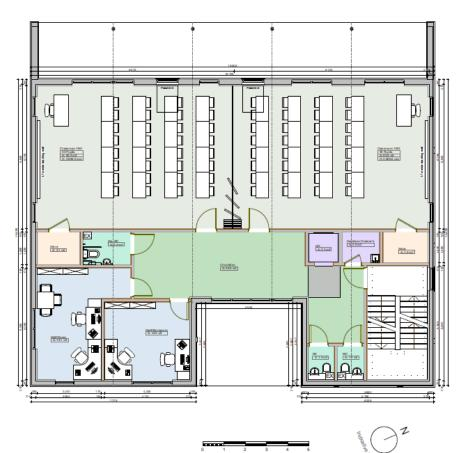
## Ground floor plan



## First floor plan

Site conditions are indicative only.
indicative plan layout. Furniture shown
or purposes of illustration.
ntemal ceiling height: 2600mm
First Floor Area (including linings and
partitions): 239.1sqm
Total Floor Area (including linings and
partitions): 478.2sqm
Vertical timber cladding.
Aluminium window frames.





First Floor Plan- 1:100 (at A3)

© 2020 Metropolis Architecture Ltd.

13 Planning PRELIM: Block 11 High School / July 2020

## Elevations and section



## Visuals



© 2020 Metropolis Architecture Ltd.

17A Planning PRELIM: Block 11 High School / July 2020



## Key Planning Matters

- Design and siting
- Traffic and highway safety
- Neighbouring amenity

## Summary of recommendation

The recommendation is to grant planning permission subject to the schedule of conditions set out in the officer report.

The proposed development will provide much needed temporary accommodation for up to 120 year 7 pupils whilst the new High School in Leckhampton in completed. The subsequent retention and repurposing of the building for use as teaching space for the Balcarras Business Studies Department will enhance the facilities currently offered by the school.

The proposed building is highly sustainable in its design, will be visually attractive, and will sit comfortably within its context.

The school has carried out an assessment of their needs in relation to external recreation space for informal gathering and play, and are satisfied that more than adequate space will remain available following the construction of the building.

The application has been thoroughly assessed by the Local Highway Authority (LHA) who raise no objection.

# December Planning Committee

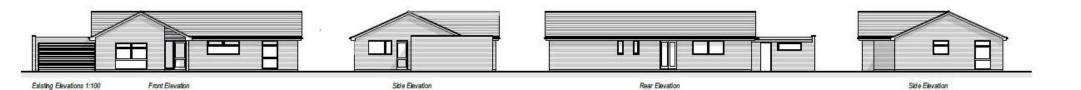
17<sup>th</sup> December 2020

## 20/01907/FUL – 4 Hartley Close

Proposed works:

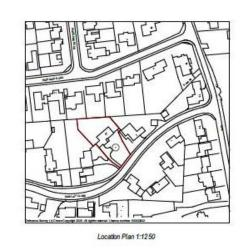
Extensions, alterations and remodelling works to form two storey flat roof dwelling

The application is at planning committee at the request of Councillor Baker who raises concerns with the design and its impact on the character of the street scene, these concerns have also been raised in the Parish Council's comments.





Existing Ground Floor Plan 1:50



N



Site Location Plan, Existing Floor Plan and Elevations



Front of existing property (photo taken from the road)



View of rear garden (photo shows roof's of the properties to the rear of the site in Highland Road)



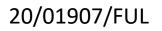
Existing Street Scene (Facing North West)



Existing Street Scene (facing north east)



View of application site from rear/side garden of no.6 Hartley Close





Proposed site/block plan

20/01907/FUL



Proposed floor plans

20/01907/FUL



**Proposed Elevations** 

Page 22

## Key Planning Matters

- Design
- Impact on character of the area and street scene
- Impact on neighbouring amenity

## Summary of Conditions

- Time
- Approved plans
- Obscure glazed window to rear (En-suite)

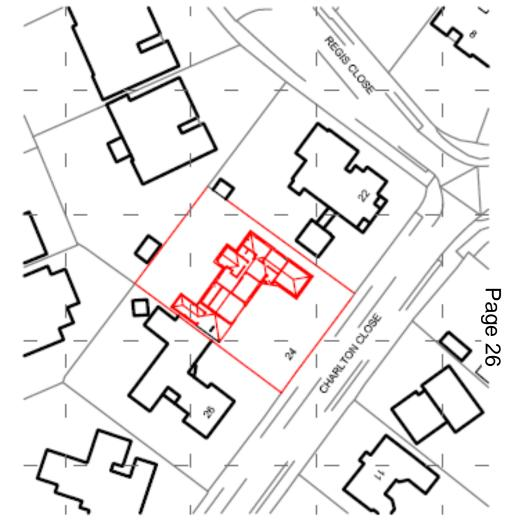
## 24 Charlton Close 20/01946/FUL

Proposed works:

Proposed car port and garage - re-roofing and render walls (revised proposal to previously approved application; 20/00542/FUL, to increase the width of the car port) (part retrospective).

The application is at planning committee at the request of Councillor Harvey due to an overbearing impact, loss of amenity and not building in accordance with approved plans.

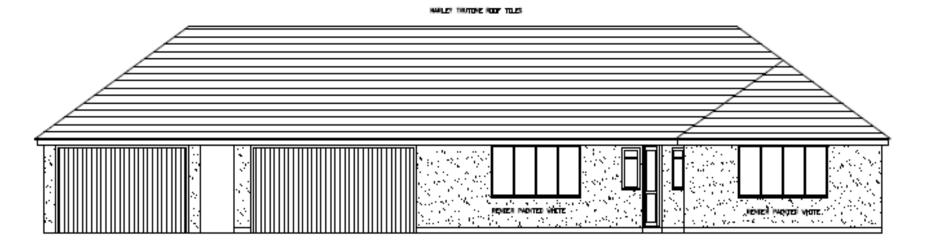




Aerial satellite view & site location plan of 24 Charlton Close

# Existing and proposed front elevations

EXISTING FRONT ELEVATION



PROPOSED FRONT ELEVATION

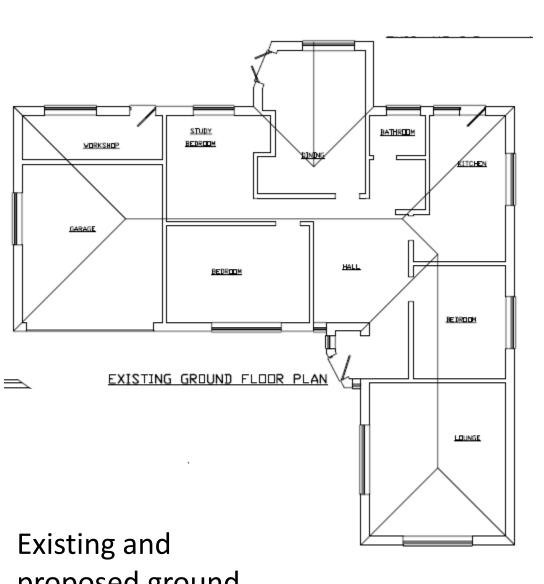


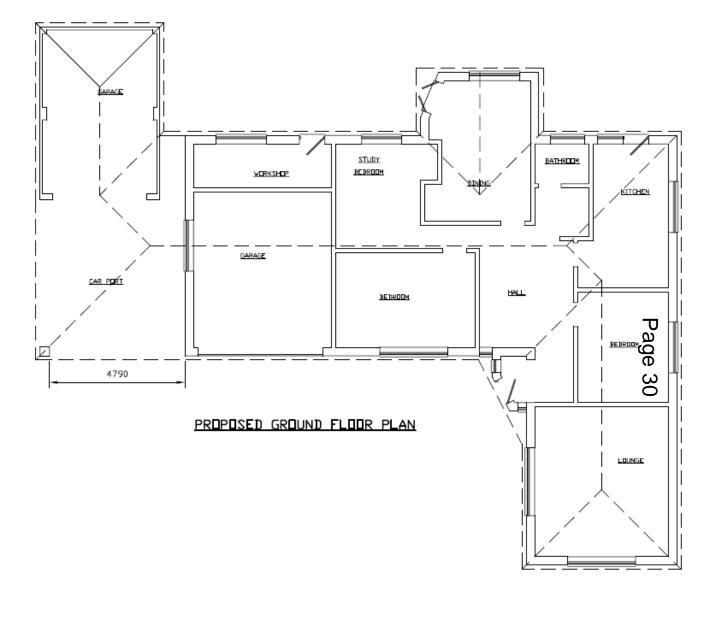
PROPOSED REAR ELEVATION

Page 28



PROPOSED SIDE ELEVATION





proposed ground floor plan

The site, prior to the works. Taken from Google street view





Page 31















## Key planning matters

- Design
- Impact on neighbouring amenity



# December Planning Committee

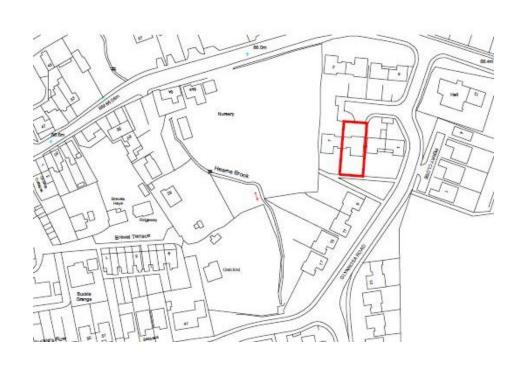
17<sup>th</sup> December 2020

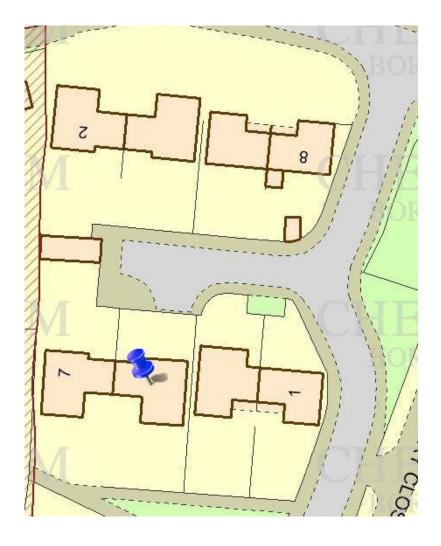
#### 20/01944/FUL – 5 Glynrosa Road

Proposed works:

Two storey front extension, single storey rear extension and first floor extension over garage

The application is at committee at the request of Councillor McCloskey who raises concerns regarding the scale of the proposed development, subservience and the impact on the character of the surroundings. These concerns are also raised in a Parish Council objection.





#### Photo 1



Rear of existing property (application site on the left)



#### Front of existing property (application site on the right)



#### Rear of existing property (application site on the left)





Windows in the side elevation of neighbours property (7 Glynrosa Road)



(Rear elevation of properties fronting East End Road)

(Front Elevations)

Photos to show local context – properties 2-8 East End Road



Street scene view - front elevations of 1-7 Glynrosa Road



(9 - 11 Glynrosa Road)

Page 45

Photos to show local context

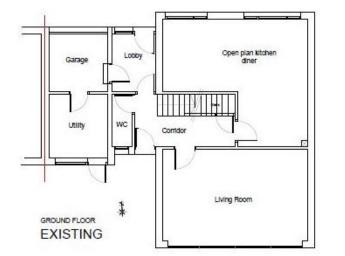



Existing and proposed block plans

20/01944/FUL





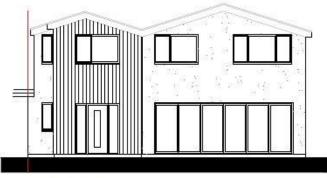


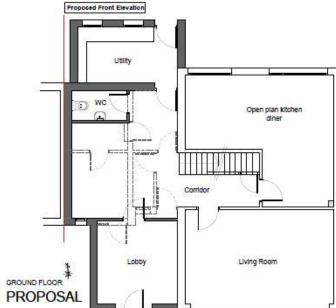


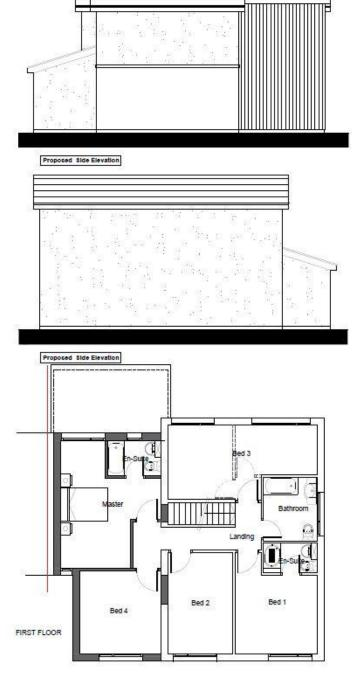
#### Existing floor plans and elevations



Proposed Rear Elevation







#### Proposed floor plans and elevations

#### Key Planning Matters

- Design
- Impact on character of the area
- Impact on neighbouring amenity

## Summary of Conditions

- Time
- Approved plans
- Render and roof tiles to match existing

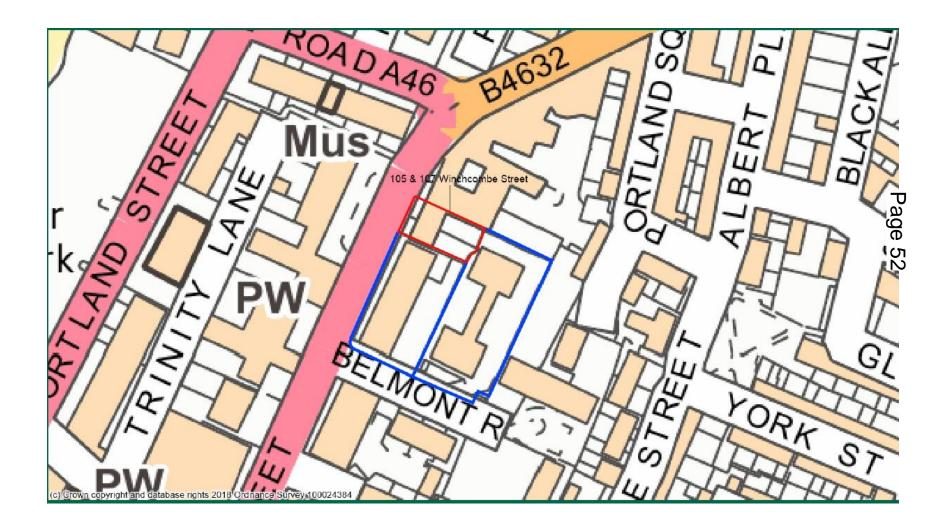
#### 105 [&107] Winchcombe St

20/01509/LBC


Installation of two box gutters to gable of 105 Winchcombe Street, and fitting of new lead valleys.

[Installation of 2 box gutters to gable of 105 Winchcombe Street and new raised valley gutters to 105 & 107 Winchcombe Street]

#### Site location plan



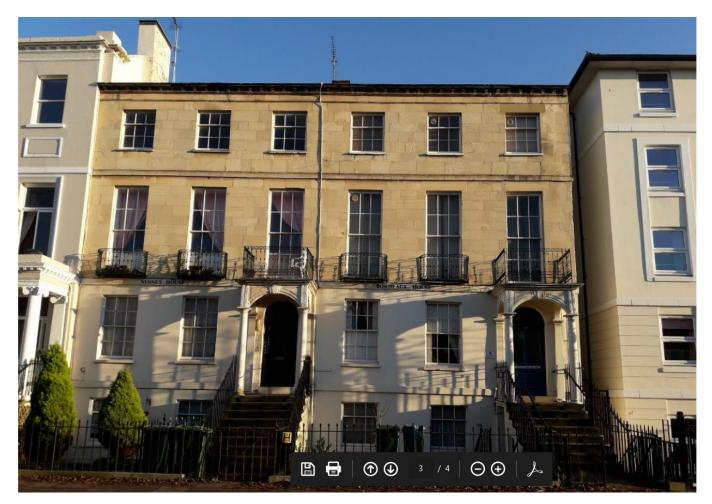
#### Front parapet gutter



#### Central valley gutter



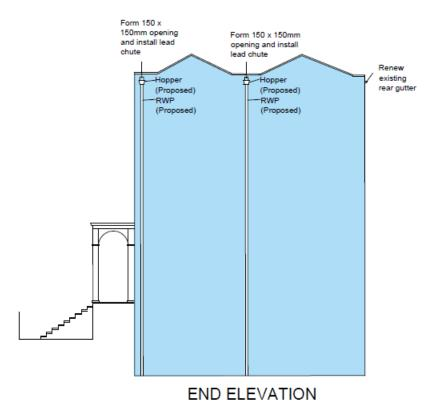
# Front elevation (proposed downpipes to gable end at right)



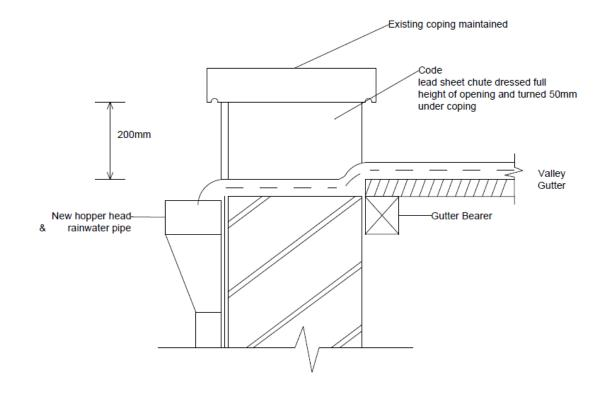
# Rear elevation (proposed downpipes to gable end at left)



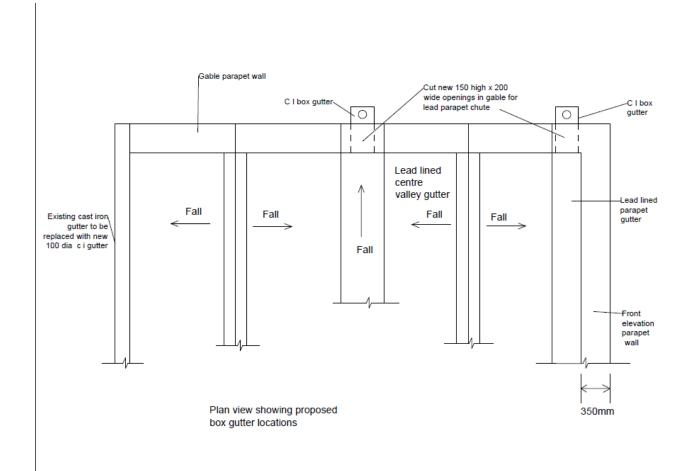
#### Side elevation/gable end (south-west) – proposed



## Gutter & hopper (proposed)



## Roof plan (proposed)



## Key planning matters

• The impact of the proposed scheme on the significance of the listed buildings.

## Summary of recommendation

- The scheme will not be detrimental to the significance of the listed buildings as their architectural and evidential value will remain.
- Recommend approval.

# December Planning Committee

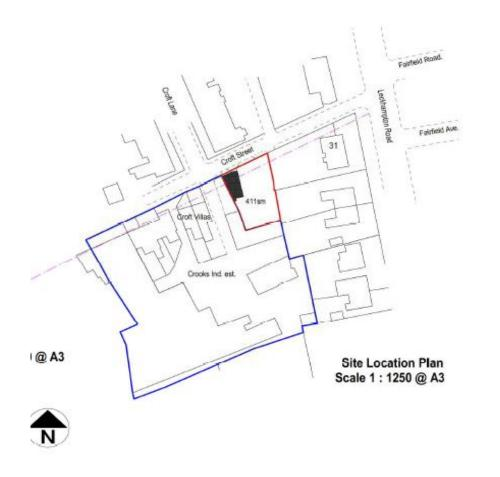
17<sup>th</sup> December 2020

#### 20/01031/FUL – Crooks Industrial Estate

Proposed works:

Construction of 2 dwellings fronting Croft Street including new access and associated external works

The application is at planning committee at the request of Councillor Cooke due to neighbouring concerns. Concerns have also been raised by the Architects Panel.





Aerial photo of site



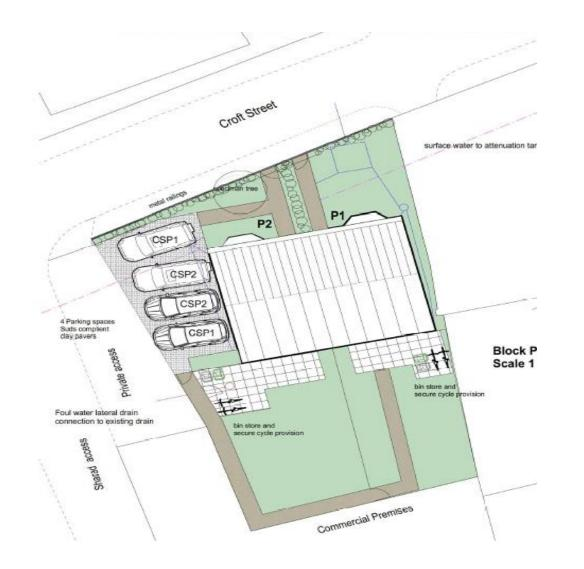
Street View photo from Croft Street looking towards site



Street View photo of site

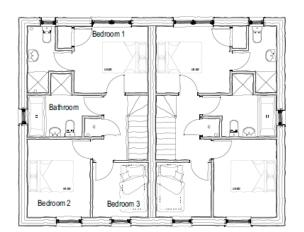


Street View looking west towards site



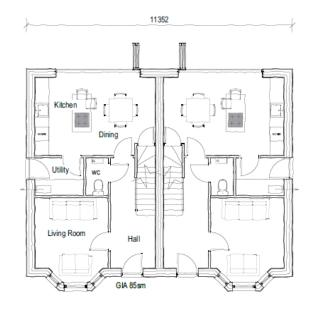
20/01031/FUL

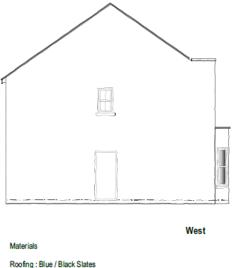






First Floor Plan





Walling · Coloured Pender



South

Steve Mitchell Building Design

2 Court Orchard,

Proposed floor plans and elevations

20/01031/FUL

#### Key Planning Matters

- Principle
- Design
- Impact on neighbouring amenity
- Highways

## Summary of Conditions

- Time
- Approved plans
- Submission of materials
- Parking and turning to be provided prior to occupation
- Submission of landscaping scheme
- Hedge Protection Plan
- Construction Method Statement



Pittville Pump Room East Approach Drive Cheltenham

20/01702/LBC Investigative survey to open up three sections of the balcony

#### Site location plan




#### **Front Elevation**



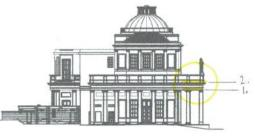
#### Elevations




Front Elouation



East Elevation





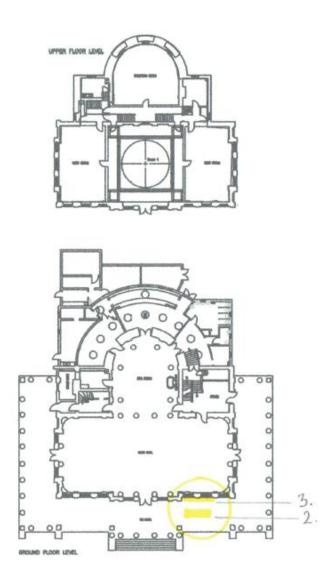


Horth Elevation

OPENING UP OF 3 SECTIONS: I. UNDERSIDE OF PORTICO 2. A SMALL PART OF BALCONY DECK 3. THE EDGE BETWEE BALCONY ROOF AN 7

WALL TO MAIN BUIL NG

#### **Floor Plans**



## Key planning matters

 The impact of the proposal on the significance of the grade II\* listed building and the wider setting of the grade II listed park and garden.

## Summary of recommendation

- Temporary opening up works are necessary to establish the extent of damage related to water ingress. The works do not affect historic fabric.
- The works will sustain significance of the heritage assets as their architectural and historic significance will remain.
- **Recommendation:** grant with conditions.
- Works to address the damage related to water ingress will be subject to a separate listed building consent application.